4.4 KEY NATIONAL STORIES IN WEST COAST/TAI POUTINI CONSERVANCY

The West Coast was the second recipient of the tsunami of goldrush migrants into New Zealand. The Otago fields were left depleted by the movement of miners to the West Coast (within the Province of Canterbury at the time). Migrants also came directly from Victoria and New South Wales, and this influence was significant (Table 4). The Victorian influence was felt in the West Coast population. There were more Irish on the Coast, and the Catholic Church played a greater role than in other provinces. There were also a considerable number of Chinese who came via Otago after 1865. The goldrushes were the genesis of many West Coast towns, both extant (such as Hokitika, Westport, and Okarito) and abandoned (such as Dilmanstown, Goldsborough, and Six Mile).

Much of the early European exploration of the West Coast, often with the assistance of tangata whenua, occurred in the pursuit of gold. Whereas in Otago the runholders had expanded into much of the gold-bearing areas, on the West Coast the miners were the first pakeha settlers. The West Coast river ports were dangerous but gave ready access to sea transport routes, particularly to the East Coast of Australia, and Melbourne in particular. The route to Nelson also proved important in the early goldrush era.

Living conditions on the West Coast were especially difficult because of the isolation, dispersed nature of the fields, and distinctive climate. Death by drowning and disease were common on West Coast goldfields—'The New Zealand Death' (by drowning) was a particular feature.

Richard John Seddon's West Coast association is important. The charismatic politician was a miner and publican at Kumara, where he established his political credentials. His most distinctive personal political achievement, the passing of the Old Age Pensions Act in 1898, can be seen as targeting the ageing mining constituency on the West Coast.

Seddon and the image of the digger are central to the image of the West Coast and both reflect an extractive economic base that has only begun to change in this generation.

Many of the stories associated with industrial quartz mining can be told at the Reefton mining sites. Although Waihi mining produced more gold over a longer period, Reefton mining was distinctive in its scale in the South Island, and the strength of its industrial unionism was comparable with that at Waihi.

TABLE 4. WEST COAST/TAI POUTINI CONSERVANCY (FIRST SUBSTANTIAL ALLUVIAL RUSH 1864).

| HISTORIC THEMES | SUB-THEMES | STORIES THAT DEMONSTRATE THE THEMES | SIGNIFICANCE OF STORY AT WEST COAST SITES |
|---|--|---|---|
| 2.4 Migrating | 2.4.1 Migrating to save or preserve a way of life | Much of the migration to the West Coast was from Otago and then from Victoria. Even more so than Otago, West Coast miners were sojourners, i.e. there for the gold and then moved on. So were shopkeepers. | High national |
| | 2.4.2 Migrating to seek opportunity | The 'tsunami effect' of migration on the West Coast was more pronounced, i.e. bigger wave and fewer people left afterwards. The Irish and Chinese components were higher. | High national |
| | 2.4.5 Changing the face of rural and urban New Zealand through migration | Many West Coast towns owe their existence to gold, e.g. Hokitika, Charleston, Westport. There are also | High national |
| 3.3 Surveying the land | 3.3.3 Prospecting for precious metals | There had been very limited European exploration of the West Coast prior to the goldrushes, although again much of this 'exploration' was guided by local Māori. | High national |
| 3.4 Utilising national resources | 3.4.3 Mining | This was the second wave of the goldrush phenomenon and many of the techniques were similar to those used in Otago. 'Blacksanding was distinctive.' | Moderate national |
| | | While the scale of dredging on the West Coast was not as extensive as Otago 1890–1910, it lasted longer and there are several remaining dredge hulks such as the two at Gillespies Beach and the dredge at Okarito. | High national |
| | | The later industrial quartz mining around Reefton and in the Grey Valley is also of national significance. | |
| 3.6 Recruiting labour | | While not particularly relevant to alluvial mining, the Reefton miner involvement in the 1912 Waihi strike/lockout is of national significance. | High national |
| | | Quartz miners were also drawn from a range of nationalities including Cornishmen, Australians and later Italians. | |
| 3.7 Establishing communications | 3.7.3 Establishing postal service | The establishment of connections with Victoria was distinctive as was the rejection of Canterbury administration. Not too sure if the postal service establishment is documented. | Moderate national |
| 3.11 Altering the environment | 3.11.1 Regulating waterways | The alteration to the environment on the coast was considerable, particularly via sluicing and later dredging. However, many early sites are now hard to distinguish because of regrowth. | Moderate regional/ local |
| 3.15 Developing economic links outside New Zealand | | The West Coast link with Australia was distinctive, e.g. Victoria, Reuters at Hokitika. | High national |
| 3.18 Financing New Zealand | | It may be a challenge to tell this story from the West Coast, possibly from Hokitika. | Moderate national |
| 4.5 Making settlements to serve rural New Zealand | | There are a lot of ghost towns on the West Coast. This story of rapid growth and decline could be featured. | Moderate national/ regional |

(continued next page)

| THEMES | SUB-THEMES | STORIES THAT DEMONSTRATE THE THEMES | SIGNIFICANCE |
|--|---|--|------------------------------------|
| 5.1 Working in harsh conditions | 5.1.2 Coping with dandangerous jobs and workplaces | The West Coast climate made pioneering living and working conditions particularly challenging. There are a lot of individuals who could be used, e.g. Biddy of the Buller. The 'New Zealand death', i.e. by drowning, was a feature, e.g. Superintendent Robinson. | High national |
| | | Silicosis in industrial quartz mining. Workers Compensation legislation. | High national |
| 5.6 Working in the home | | West Coast living conditions were distinctively difficult. | Moderate national |
| 7.6 Administering New Zealand | 7.6.3 Policing | While the police system was developed in Otago, there are some great law and order stories on the West Coast, e.g. the 1868 riots. | Moderate national |
| | 7.6.4 Dispensing justice 7.6.6 Providing services and welfare | Much the same as above. In later time, Seddon's Old Age Pensions Act was supposedly targeting the unemployed old miners on the West Coast. | Moderate regional High national |
| 7.8 Establishing a regional and local identity | | The digger image is probably stronger on the West Coast than elsewhere. | High regional |
| 9.5 Living outside a family partnership | | The single life was probably a greater feature on the West Coast than elsewhere because of the lack of settlement. | High national |

NZ Historic Places Trust registered sites

| NO. | NAME | LOCATION |
|------|----------------------------------|--------------------------|
| 263 | Reefton School of Mines Building | 22 Shiel Street, Reefton |
| 5008 | Donovan's Store | Okarito |

Key associated sites and groups

History House, Greymouth

Ross Visitor Centre

Shanty Town

West Coast Historical Museum, Hokitika


DOC Information Centre, Reefton

DOC Visitor Centre, Punakaiki

DOC West Coast Conservancy VAMS sites

| VAMS SITE NO. | NAME | TYPE OF Visitor | PRIMARILY Quartz or |
|------------------|--|--------------------|------------------------|
| | | ACCESS | ALLUVIAL |
| Buller area | | | |
| 1201025 | Upper Fenian/Adams Flat track/Fenian goldfield | Day visitors | Alluvial |
| 1202013 | Britannia Track | Day visitors | Quartz |
| 1202033 | Argyle dam and water race | No visitors | Alluvial |
| 1203003 | Brighton cemetery | Short-stop | Related to |
| | · | • | alluvial |
| 1202031 | Constant Bay | Short-stop | Alluvial |
| 1203020/25/9 | Inland pack track (access to Brighton/Fox R.) | Back-country | Alluvial |
| 1204001 | Lyell campsite | Day visitors | Quartz |
| 1204002 | Lyell walkway | Day visitors | Quartz |
| Greymoutb a | rea | | |
| 1204003 | Croesus battery | Day visitors | Quartz |
| 1204009 | Larry Creek track | Back-country | Quartz |
| 1204019 | Reefton School of Mines Historic building | Short-stop | Quartz |
| 1204025 | Murray Creek Track | Day visitors | Quartz |
| 1204028 | Inglewood Branch track | Day visitors | Quartz |
| 1204031 | Lankey Creek track | Day visitors | Quartz |
| 1204039 | Big River track to Waiuta | Back-country | Quartz |
| 1204040 | Big River historic settlement | Day visitors | Quartz |
| 1204042 | Big River winder and boiler | Day visitors | Quartz |
| 1204043 | Big River mine and poppethead | Day visitors | Quartz |
| 1204057 | Waiuta town walk | Day visitors | Quartz |
| 1204058 | Blackwater mine | Day visitors | Quartz |
| 1204061 | Prohibition Mine and Ball Mill | Day visitors | Quartz |
| 1204063 | Snowy Battery track to Waiuta | Day visitors | Quartz |
| 1204064 | Joker level-incline Tramway | Day visitors | Quartz |
| 1205004 | Croesus track | Back-country | Quartz |
| 1205006 | Garden Gully track | Day visitors | Quartz |
| 1205019 | Nelson Creek amenity area | Day visitors | Alluvial |
| 1206102 | Māori Gully cemetery | No visitors | Associations |
| | | | with alluvial |
| 1205054 | Goldsborough Picnic Area campsite | Overnight | Alluvial |
| 1205055 | Goldsborough track | Day visitors | Alluvial |
| 1205073 | Ross goldfield historic walkway | Day visitors | Alluvial |
| 1205074 | Ross goldfield historic reserve | Day visitors | Alluvial |
| 1205073 | Ross goldfield historic walkway | Day visitors | Alluvial |
| 1205074 | Ross goldfield historic reserve | Day visitors | Alluvial |
| 1205077 | Kaniere water race walkway | Day visitors | Alluvial |
| 1205091 | Styx Valley track | Back-country | Alluvial/quartz |
| 1205104 | Arahura Valley track | Back-country | alluvial/quartz |
| Franz Joseph | area | | |
| 1206014 | Harihari Coastal walkway | Day visitors | Alluvial |
| 1206032 | Three mile pack track | Day visitors | Alluvial |
| 1206045 | Tatare Tunnels | Day visitors | Alluvial |
| 1206035 | Donovans Hove | Short-stop | Alluvial |
| South Westla | nd area | | |
| 1207001 | Galway Beach track | Back-country | Alluvial |
| 1207003 | Gillespie's Beach | Day visitors | Alluvial |
| 1207006 | Miners' Cemetery walk | Short-stop | Alluvial |
| 1267043 | Gillespies' Beach historic area | No visitors | Alluvial |


West Coast images




West Coast Expedition. *Otago Punch* 1865 cartoon of prospecting party harnessing a moa. Reproduced by permission of the Alexander Turnbull Library, Wellington, N.Z. Ref. no. F-302-1/4-MNZ.



Ahaura goldmining settlement at Napoleon Hill, Grey County 1866. Reproduced by permission of the Alexander Turnbull Library, Wellington, N.Z. Ref. no. F-148337-1/2.



Sluicing on the West Coast, 1880s. Reproduced by permission of the Alexander Turnbull Library, Wellington, N.Z. Ref. no. F-44511-1/2.



'Black sanding' at Rahui, near Charleston. Reproduced by permission of the Alexander Turnbull Library, Wellington, N.Z. Ref. no. F-15698-1/2.



Ross United goldfields shaft, Ross Flat. Reproduced by permission of the Alexander Turnbull Library, Wellington, N.Z. Ref. no. C-27253-1/2.

4.5 KEY NATIONAL STORIES IN SOUTHLAND CONSERVANCY

Southland was an also-ran in the early goldrushes and its most distinctive story is of Superintendent Menzie's attempt to obtain goldfield revenues (Table 5). There was an extensive Chinese settlement at Round Hill, and the scale of this settlement and the scale of the relict landscape are distinctive. The stories of quartz prospecting in Preservation Inlet are distinctive because of its lateness and the difficulty with which it was undertaken.

Interpretation may provide a challenge. The few alluvial sites in the north of the Conservancy, Nokomai, Upper Waikaia, are relatively inaccessible. Round Hill would seem to offer some interesting possibilities. There is also the potential to develop the Longwoods Track group, Riverton, including developing a track to Pot's Race.

TABLE 5. SOUTHLAND CONSERVANCY (FIRST SUBSTANTIAL ALLUVIAL RUSH 1861?).

| HISTORIC THEMES | SUB-THEMES | STORIES THAT DEMONSTRATE THE THEMES | SIGNIFICANCE OF STORY TOLD AT SOUTHLAND SITES |
|---|--|--|---|
| 2.4 Migrating | 2.4.1 Migrating to save or preserve a way of life | Early goldrush sites were at Nokomai, Mataura, Orepuki, and in the Waikaia Valley. The Chinese at Round Hill are distinctive, although the ultimate scale of this migration was less than at Otago and the West Coast. | Moderate national |
| | 2.4.2 Migrating to seek opportunity | Similar to Otago, but again the scale of the migration was less. | Moderate national |
| | 2.4.5 Changing the face of rural and urban New Zealand through migration | Although not so many towns were established as a result of Southland goldrushes, there were Switzers, Waikaia, Nokomai, Round Hill, and Orepuki. | Moderate national |
| 3.3 Surveying the land | 3.3.3 Prospecting for precious metals | The early techniques were similar to those used on the West Coast and Otago. | Moderate national |
| | | The isolation and technical difficulties of mining in Preservation Inlet from the late 1880s is distinctive, although much of this mining activity was quartz mining. | Moderate national/ high regional |
| 3.4 Utilising national | 3.4.3 Mining | Mining was never as dominant a feature of the Southland economy as that of Otago. | Low national |
| resources | | Round Hill Hydraulic Sluicing operated for a very long time. Longwoods as a water race network. | Moderate national Moderate national |
| 3.6 Recruiting | | Possibly stories associated with getting a labour force to Preservation Inlet quartz mining. | Low national |
| | | Stories of the Chinese settlement at Round Hill distinctive because of the large scale. | High national |
| 3.7 Establishing communications | 3.4.3 Establishing postal service | Example of establishing the phone line to Tuatapere and to Preservation Inlet. | Low national/ medium regional |
| 3.11 Altering the environment | 3.11.1 Regulating waterways | | Low national |
| 3.15 Developing economic links outside New Zeal | and | | Low national |

(continued next page)

| THEMES | SUB-THEMES | STORIES THAT DEMONSTRATE THE THEMES | SIGNIFICANCE |
|--|---|--|------------------------------------|
| 3.18 Financing New Zealand | | | Low national |
| 4.5 Making settlements to serve rural New Zealand | | Limited research available. | Low national |
| 5.1 Working in harsh conditions | 5.1.2 Coping with dangerous jobs and workplaces | | Moderate national |
| 5.6 Working in the home | | | Low national |
| 7.6 Administering New Zealand | 7.6.3 Policing | Superintendent Menzies' attempt to set up a police station in Queenstown is a distinctive story. | High national |
| | 7.6.4 Dispensing justice 7.6.6 Providing services and welfare | Example of murder of William Chinn at Waiau. Chinese miners and access to Riverton Hospital. | Low national Moderate national |
| 7.8 Establishing a regional and local identity | | | Low national/ moderate regional |
| 9.5 Living outside a family partnership | | | Low national |

DOC Southland Conservancy sites

| | Round Hill | ACCESS | Alluvial |
|----------|------------|------------------------------|------------------------------------|
| SITE NO. | NAME | TYPE OF VISITOR ACCESS | PRIMARILY QUARTZ OR ALLUVIAL |

NZ Historic Places Trust registered sites

There are no NZHPT registered goldfields sites in Southland

Key associated sites and groups

Southland Museum

Southland images



Chinese gold sluicing at Winding Creek, Waikaka, Southland. Rev. G.H. McNeur seated at back. Reproduced by permission of the Alexander Turnbull Library, Wellington, N.Z. Ref. no. F-19144-1/2.



Rev. G.H. McNeur sluicing at Naseby, Southland, c. 1900. Reproduced by permission of the Alexander Turnbull Library, Wellington, N.Z. Ref. no. F-19162-1/2.

Continue to next file: SFC262d.pdf